

Adopted from part of the aerial photograph taken by the Survey and Mapping Office of Lands Department at a flying height of 3,000 feet, Photo No. E098658C dated 6 July 2020. 摘錄自地政總署測繪處在3,000呎的飛行高度拍攝之鳥瞰照片,照片編號E098658C,飛行日期為2020年7月6日。

Notes:

- reason that the boundary of the Development is irregular.
- 3. The vendor advises prospective purchasers to conduct an on-site visit for a better understanding of the development site, its surrounding environment and the public facilities nearby.


附註:

- 發展項目的鳥瞰照片之副本可於售樓處開放時間內免費查閱。 1
- 2. 由於發展項目的邊界不規則的技術原因,此鳥瞰照片所顯示的範圍可能超過《一手住宅物業銷售條例》所規定的範圍。
- 3. 賣方建議準買方到有關發展地盤作實地考察,以對該發展地盤、其周邊地區環境及附近的公共設施有較佳了解。

Survey and Mapping Office, Lands Department, The Government of HKSAR © Copyright reserved - reproduction by permission only. 香港特別行政區政府地政總署測繪處 © 版權所有,未經許可,不得複製。

Copy of the aerial photograph of the Development is available for free inspection at the sales office during opening hours.
The aerial photograph may show more than the area required under the Residential Properties (First-hand Sales) Ordinance due to the technical

Location of the Development 發展項目的位置



Adopted from part of the aerial photograph taken by the Survey and Mapping Office of Lands Department at a flying height of 3,000 feet, Photo No. E149786C dated 15 February 2022. 摘錄自地政總署測繪處在3,000呎的飛行高度拍攝之鳥瞰照片,照片編號E149786C,飛行日期為2022年2月15日。

Notes:

- 1. Copy of the aerial photograph of the Development is available for free inspection at the sales office during opening hours.
- technical reason that the boundary of the Development is irregular.
- 3. The vendor advises prospective purchasers to conduct an on-site visit for a better understanding of the development site, its surrounding environment and the public facilities nearby.

附註:

- 發展項目的鳥瞰照片之副本可於售樓處開放時間內免費查閱。 1.
- 2.
- 3. 賣方建議準買方到有關發展地盤作實地考察,以對該發展地盤、其周邊地區環境及附近的公共設施有較佳了解。


This blank area falls outside the coverage of the relevant aerial photograph 鳥瞰照片並不覆蓋本空白範圍

Location of the Development 發展項目的位置

Survey and Mapping Office, Lands Department, The Government of HKSAR © Copyright reserved - reproduction by permission only. 香港特別行政區政府地政總署測繪處 © 版權所有,未經許可,不得複製。

2. The aerial photograph may show more than the area required under the Residential Properties (First-hand Sales) Ordinance due to the

由於發展項目的邊界不規則的技術原因,此鳥瞰照片所顯示的範圍可能超過《一手住宅物業銷售條例》所規定的範圍。



Adopted from part of the aerial photograph taken by the Survey and Mapping Office of Lands Department at a flying height of 3,000 feet, Photo No. E149785C dated 15 February 2022. 摘錄自地政總署測繪處在3,000呎的飛行高度拍攝之鳥瞰照片,照片編號E149785C,飛行日期為2022年2月15日。

Notes:

- 1. Copy of the aerial photograph of the Development is available for free inspection at the sales office during opening hours.
- 2. The aerial photograph may show more than the area required under the Residential Properties (First-hand Sales) Ordinance due to the technical reason that the boundary of the Development is irregular.
- 3. The vendor advises prospective purchasers to conduct an on-site visit for a better understanding of the development site, its surrounding environment and the public facilities nearby.

附註:


- 發展項目的鳥瞰照片之副本可於售樓處開放時間內免費查閱。 1.
- 2. 由於發展項目的邊界不規則的技術原因,此鳥瞰照片所顯示的範圍可能超過《一手住宅物業銷售條例》所規定的範圍。
- 3. 賣方建議準買方到有關發展地盤作實地考察,以對該發展地盤、其周邊地區環境及附近的公共設施有較佳了解。

Location of the Development 發展項目的位置

Survey and Mapping Office, Lands Department, The Government of HKSAR © Copyright reserved - reproduction by permission only.

香港特別行政區政府地政總署測繪處 © 版權所有,未經許可,不得複製。

This blank area falls outside the coverage of the relevant aerial photograph 鳥瞰照片並不覆蓋本空白範圍



Adopted from part of the aerial photograph taken by the Survey and Mapping Office of Lands Department at a flying height of 3,000 feet, Photo No. E149930C dated 15 February 2022. 摘錄自地政總署測繪處在3,000呎的飛行高度拍攝之鳥瞰照片,照片編號E149930C,飛行日期為2022年2月15日。

Notes

- 1. Copy of the aerial photograph of the Development is available for free inspection at the sales office during opening hours.
- technical reason that the boundary of the Development is irregular.
- 3. The vendor advises prospective purchasers to conduct an on-site visit for a better understanding of the development site, its surrounding environment and the public facilities nearby.

附註:


- 發展項目的鳥瞰照片之副本可於售樓處開放時間內免費查閱。 1.
- 由於發展項目的邊界不規則的技術原因,此鳥瞰照片所顯示的範圍可能超過《一手住宅物業銷售條例》所規定的範圍。 2.
- 3. 賣方建議準買方到有關發展地盤作實地考察,以對該發展地盤、其周邊地區環境及附近的公共設施有較佳了解。

This blank area falls outside the coverage of the relevant aerial photograph 鳥瞰照片並不覆蓋本空白範圍

Location of the Development 發展項目的位置

Survey and Mapping Office, Lands Department, The Government of HKSAR © Copyright reserved - reproduction by permission only. 香港特別行政區政府地政總署測繪處 © 版權所有,未經許可,不得複製。

2. The aerial photograph may show more than the area required under the Residential Properties (First-hand Sales) Ordinance due to the



Adopted from part of the aerial photograph taken by the Survey and Mapping Office of Lands Department at a flying height of 3,000 feet, Photo No. E149929C dated 15 February 2022. 摘錄自地政總署測繪處在3,000呎的飛行高度拍攝之鳥瞰照片,照片編號E149929C,飛行日期為2022年2月15日。

Notes:

- 1. Copy of the aerial photograph of the Development is available for free inspection at the sales office during opening hours.
- 2. The aerial photograph may show more than the area required under the Residential Properties (First-hand Sales) Ordinance due to the technical reason that the boundary of the Development is irregular.
- 3. The vendor advises prospective purchasers to conduct an on-site visit for a better understanding of the development site, its surrounding environment and the public facilities nearby.

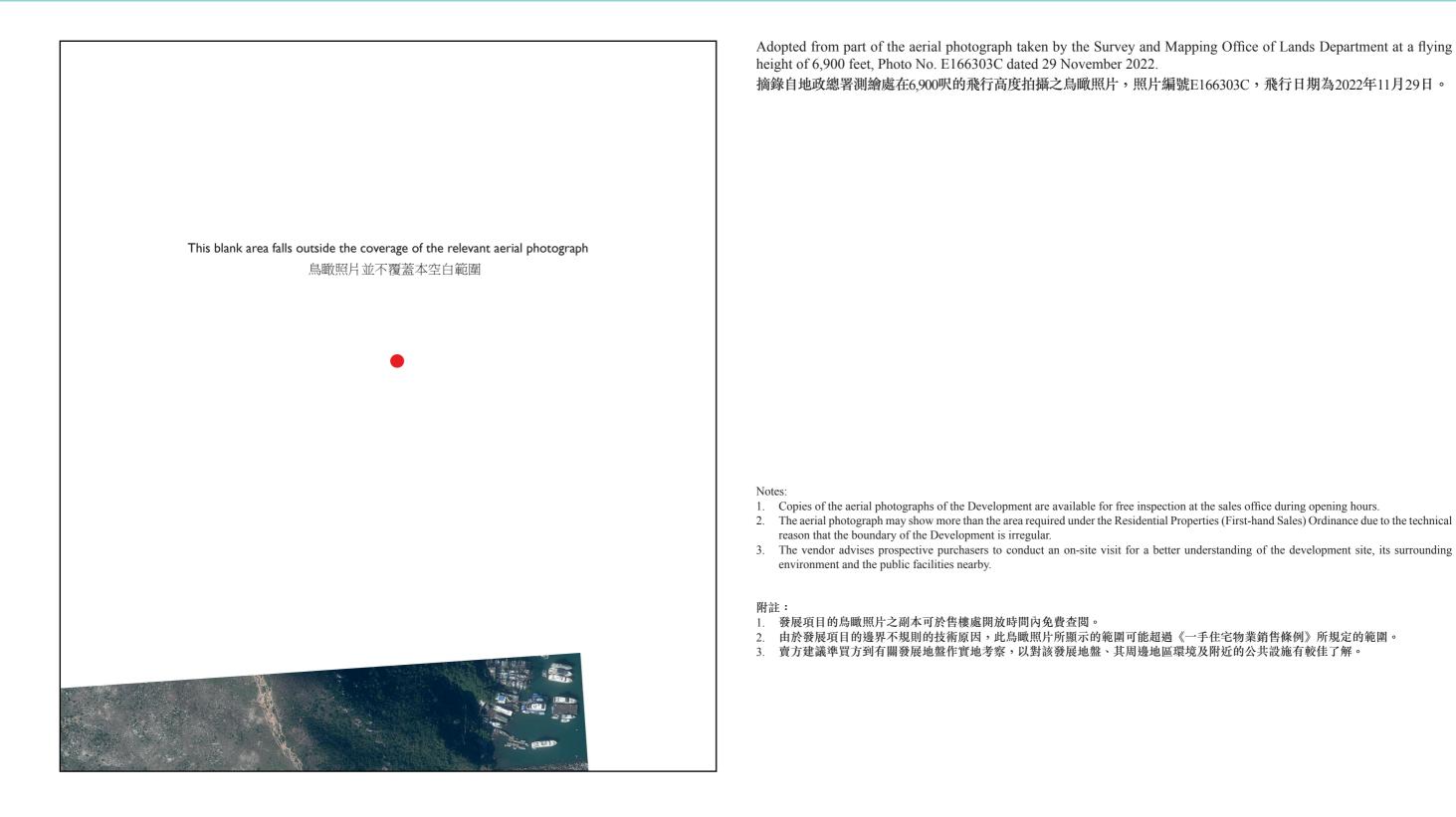
附註:

- 發展項目的鳥瞰照片之副本可於售樓處開放時間內免費查閱。 1
- 2. 由於發展項目的邊界不規則的技術原因,此鳥瞰照片所顯示的範圍可能超過《一手住宅物業銷售條例》所規定的範圍。
- 3. 賣方建議準買方到有關發展地盤作實地考察,以對該發展地盤、其周邊地區環境及附近的公共設施有較佳了解。

Location of the Development 發展項目的位置


Survey and Mapping Office, Lands Department, The Government of HKSAR © Copyright reserved - reproduction by permission only. 香港特別行政區政府地政總署測繪處 © 版權所有,未經許可,不得複製。

This blank area falls outside the coverage of the relevant aerial photograph 鳥瞰照片並不覆蓋本空白範圍



Location of the Development 發展項目的位置

Survey and Mapping Office, Lands Department, The Government of HKSAR © Copyright reserved - reproduction by permission only. 香港特別行政區政府地政總署測繪處 © 版權所有,未經許可,不得複製。



Adopted from part of the aerial photograph taken by the Survey and Mapping Office of Lands Department at a flying height of 6,900 feet, Photo No. E166302C dated 29 November 2022. 摘錄自地政總署測繪處在6.900呎的飛行高度拍攝之鳥瞰照片,照片編號E166302C,飛行日期為2022年11月29日。

Notes:

- 1. Copies of the aerial photographs of the Development are available for free inspection at the sales office during opening hours.
- 2. The aerial photograph may show more than the area required under the Residential Properties (First-hand Sales) Ordinance due to the technical reason that the boundary of the Development is irregular.
- 3. The vendor advises prospective purchasers to conduct an on-site visit for a better understanding of the development site, its surrounding environment and the public facilities nearby.

附註:

- 1. 發展項目的鳥瞰照片之副本可於售樓處開放時間內免費查閱。

Location of the Development 發展項目的位置

Survey and Mapping Office, Lands Department, The Government of HKSAR © Copyright reserved - reproduction by permission only.

香港特別行政區政府地政總署測繪處 © 版權所有,未經許可,不得複製。

由於發展項目的邊界不規則的技術原因,此鳥瞰照片所顯示的範圍可能超過《一手住宅物業銷售條例》所規定的範圍。
賣方建議準買方到有關發展地盤作實地考察,以對該發展地盤、其周邊地區環境及附近的公共設施有較佳了解。